













Map Key

- | | | | |
|--|----------------------|---|---|
|  | campground |  | highways |
|  | start & finish point |  | forest roads |
|  | aid stations |  | roads |
|  | lakes & ponds |  | trails |
|  | wilderness areas |  | course outlined in gray |
|  | forest boundary |  | previous course outlined in dashed orange |

